

General Certificate of Secondary Education Foundation Tier

Geography (Specification A)

40301F

Unit 1 Physical Geography

Insert

Figure 2a

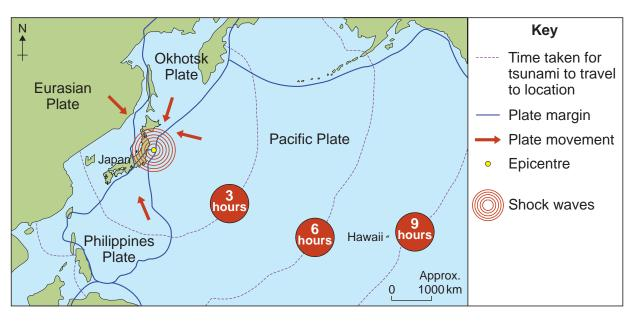


Figure 2b

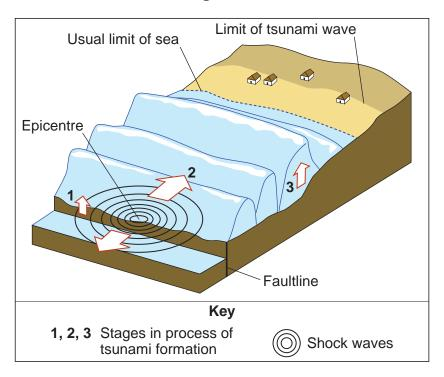


Figure 3

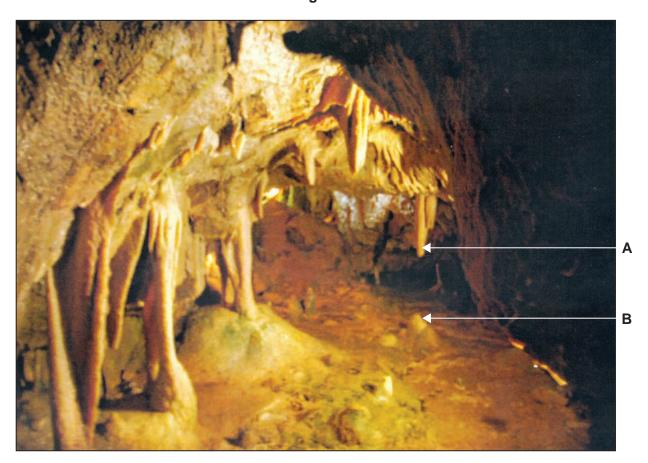
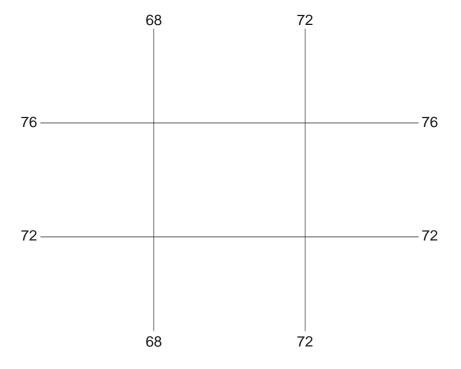


Figure 4a

We are unable to reproduce the 1:50 000 OS map extract of Ingleton and Ingleton Quarry here due to third-party copyright constraints.

The extract is taken from OS Landranger Map 98 Wensleydale & Upper Wharfedale



The full copy of this paper can be obtained by ordering 'Geography A Unit 1 Physical Geography (Foundation Tier) (40301F) (2013 Summer)' from AQA publications. Tel. 0161 953 1170.

Figure 4b

Figure 4b, the photograph of Ingleton Quarry, is not reproduced here due to third-party copyright constraints.

OS Map Extract Key
OS Map Extract Key is not reproduced here due to third-party copyright constraints.

There is no resource material printed on this page

Figure 7a




Figure 7b

At Altnaharra in the Highlands of Scotland the temperature fell to −21.2 °C, the coldest on record for 2 December.

Gatwick Airport remained closed for a second day and was not expected to open before this morning. A spokesman said that 45 cm of snow over the past two days was too much for a team of 100 people and 45 vehicles trying to clear the single runway.

The Weather Outlook

- Tomorrow: Slightly warmer across UK, reaching 5°C in the South West, 2°C in London, 0°C in Scotland.
- Sunday: Remaining slightly milder.
 Dry, sunny and pleasant over almost the entire country.
- Monday: Much colder over the whole country. Threat of thick fog and icy conditions.
- Tuesday: Little change.

© The Times December 2010

Figure 8




Figure 9a

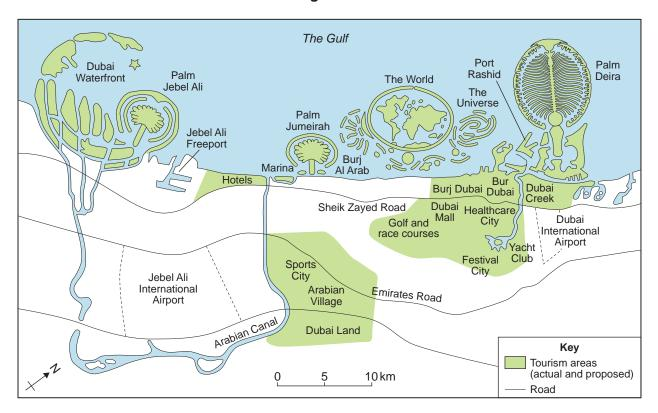


Figure 9b

Dubai's population was 1.72 million in 2009. The tourist industry has become important (18% of total national income) with over 6 million visitors a year. There are hotels catering for 'prestige tourism', including the world's only seven-star hotel (Burj Al Arab) and an international airport (37.4 million passengers in 2008). Dubai Sports City, camel and horse racing, and yacht clubs are examples of the facilities offered. A theme park, Dubai Land, is due to be built with seven different themed worlds.

Figure 11




Figure 15

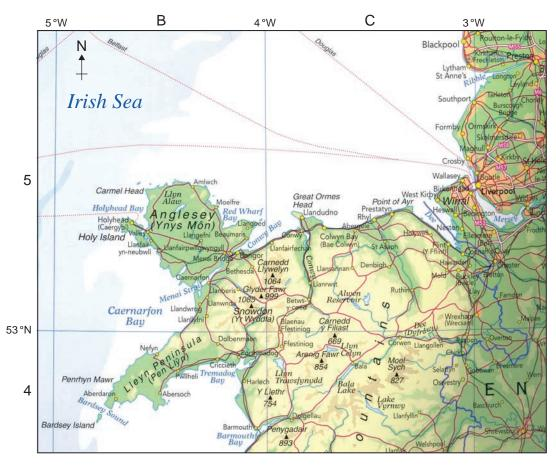




Figure 18

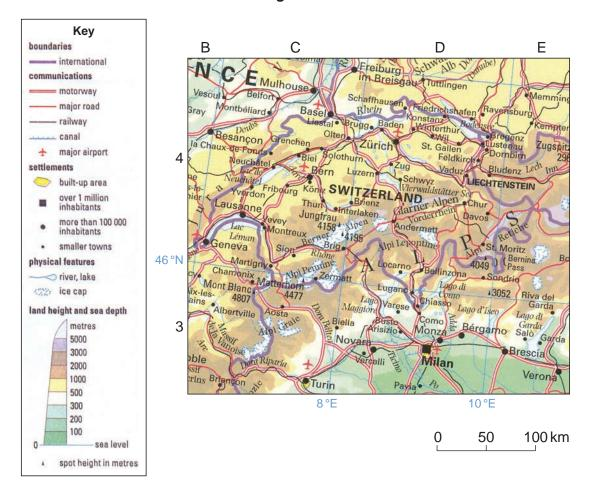
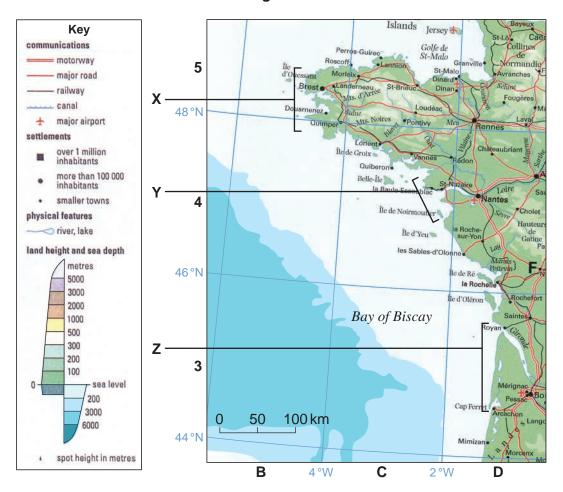


Figure 19



Figure 22



There is no resource material printed on this page

There is no resource material printed on this page

ACKNOWLEDGEMENT OF COPYRIGHT-HOLDERS AND PUBLISHERS

Permission to reproduce all copyright material has been applied for. In some cases, efforts to contact copyright-holders have been unsuccessful and AQA will be happy to rectify any omissions of acknowledgements in future papers if notified.

Figures 2a & 2b: Graphic: Rob Brooks, John Papasian © The Independent (www.independent.co.uk)

Figure 3: J Canavan

Figure 4a: Reproduced by permission of Ordnance Survey on behalf of HMSO. © Crown copyright 2012. All rights reserved.

Ordnance Survey Licence number 100041328

Figure 4b: www.wainwright-wanderings.co.uk/o0022-0063.jpg

Figure 7a: NEODAAS, University of Dundee
Figure 7b: © *The Times* December 2010
Figure 8: © Roy Hsu, Getty Images

Figures 9a & 9b: Adapted with the permission of Nelson Thornes Ltd from 'Dubai: Sustainable Development in the Desert'

by Lindsay Frost, GeoActive Online Series 21 Unit 428 first published in Spring 2010

Figure 11: J Canavan

Figure 15: © Collins Bartholomew 2012

Figures 18 & 22: from Oxford Student Atlas (OUP, 2002), copyright © Oxford University Press, reprinted by permission

of Oxford University Press.

Figure 19: J Canavan

Copyright © 2013 AQA and its licensors. All rights reserved.